

100-Year Flood–It's All About Chance

Haven't we already had one this century?

What is a Flood?

A flood is any relatively high streamflow overtopping the natural or artificial banks in any reach of a stream. Floods occur for many reasons, such as long-lasting rainfall over a broad area, locally intense thunderstormgenerated rainfall, or rapid melting of a large snow pack with or without accompanying rainfall. Because floods result from many different circumstances, not all floods are equal in magnitude, duration, or effect. Placing floods in context allows society to address such issues as the risk to life and property, and to study and understand the environmental benefits of floods. Trying to place contextual framework around floods is where such terms as "100-year flood" came into being.

So what is a 100-year flood and how is it determined?



In the 1960's, the United States government decided to use the 1-percent annual exceedance probability (AEP) flood as the basis for the National Flood Insurance Program. The 1-percent AEP flood was thought to be a fair balance between protecting the public and overly stringent regulation. Because the 1-percent AEP flood has a 1 in 100 chance of being equaled or exceeded in any 1 year, and it has a n average recurrence interval of 100 years, it often is referred to as the "100-year flood."

Scientists and engineers frequently use statistical probably (chance) to put a context to floods and their occurrence. If a particular flood magnitude being equaled or exceeded is known, then risk can be assessed. To determine these probabilities, all the annual peak streamflow values measured at a streamgage are examined. A streamgage is a location on a river where the height of the water and the quantity of flow (streamflow) are recorded. The U.S. Geological Survey (USGS) operates more than 7,500 streamgages nationwide (see map) that allow for assessment of the probability of floods. Examining all the annual peak streamflow values that occurred at a

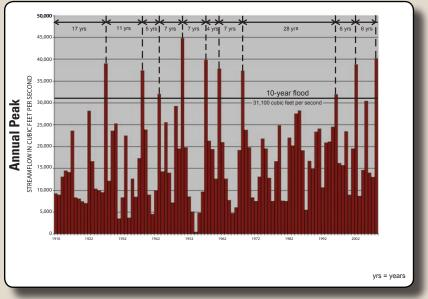


streamgage with time allows us to estimate the AEP for various flood magnitudes. For example, we can say there is a 1 in 100 chance that next year's flood will equal or exceed the 1-percent AEP flood. More recently, people talk about larger floods, such as the "500-year flood," as tolerance for risk is reduced and increased protection from flooding is desired. The "500-year flood" corresponds to an AEP of 0.2-percent, which means a flood of that size or greater has a 0.2-percent chance (or 1 in 500 chance) of occurring in a given year.

"On the river near me, we have had two 100-year floods in 15 years... I really am confused about this 100-year flood stuff...."

The "100-year flood" is an estimate of the long-term average recurrence interval, which does not mean that we really have 100 years between each flood of greater or equal magnitude. Floods happen irregularly.

Consider the following: if we had 1,000 years of streamflow data, we would expect to see about 10 floods of equal or greater magnitude than the "100-year flood." These floods would not occur at 100 year intervals. In one part of the 1,000-year record it could be 15 or fewer years between "100-year floods," whereas in other parts, it could be 150 or more years between "100-year floods."



Incidence of the 10-year flood for the Embarras River at Ste. Marie, IL (03345500). The variability in time between "10-year floods" ranges from 4 to as many as 28-years between floods.

The graph above shows how irregularly floods have occurred during the past 98 years on the Embarras River near Ste. Marie, IL. The magnitude of the 10-year flood has been determined through statistical analysis to be approximately 31,100 cubic feet per second (ft³/s). You can see from the graph that the actual interval between floods greater than this magnitude ranged from 4 to 28 years, but the average of these intervals is about 10 years.

Admittedly, use of such terms as the "100-year flood" can confuse or unintentionally mislead those unfamiliar with flood science. Because of the potential confusion, the U.S. Geological Survey, along with other agencies, is encouraging the use of the annual exceedance probability (AEP) terminology instead of the recurrence interval terminology. For example, one would discuss the "1-percent AEP flood" as opposed to the "100-year flood."

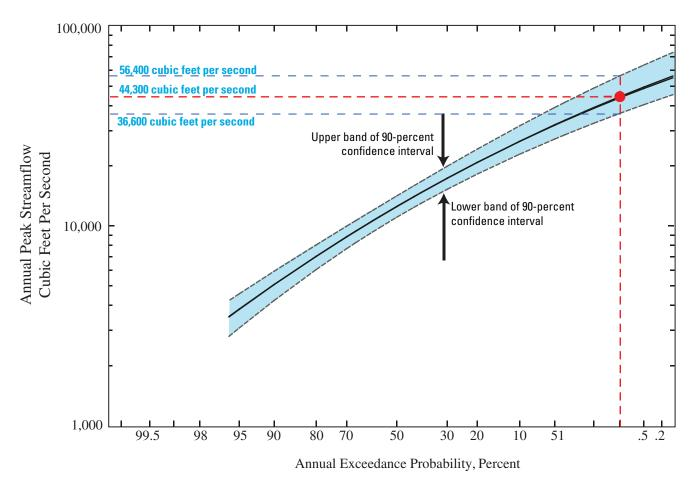




How accurate are estimates of the 1-percent Annual Exceedance Probability (AEP) Flood (also known as the 100-year flood)?

The accuracy of the 1-percent AEP flood varies depending on the amount of data available, the accuracy of those data, land-use changes in the river drainage area, climate cycles, and how well the data fits the statistical probability distribution. As as demonstration of the uncertainty in the estimates of flood probability, the flood probability relation for the Big Piney River near Big Piney, Missouri, is plotted in the figure below as the solid black line. Above and below that solid black line are two dashed lines that represent the 90-percent confidence intervals of this relation. These confidence intervals simply mean that we are 90-percent confident that the true flood magnitude for a particular AEP lies between the confidence limit lines; or, there is a 10-percent chance that the true value lies somewhere outside the confidence interval lines. The 1-percent AEP flood ("100-year flood") for the Big Piney River at this location has an estimated magnitude of 44,300 cubic feet per second (ft³/s). we know that 44,300 ft³/s is an estimate, but by looking closer at the graph, we can say that we are 90-percent confident that the true value of the 1-percent AEP flood is between 36,600 ft³/s and 56,400 ft³/s.

Most policy makers and water managers often are more concerned with the height of the water in the river (river levels) than the streamflow quantity. The uncertainty for the streamflow quantity of the 1-percent AEP flood for the Big Piney River can be translated into an uncertainty of the river level. A streamflow of 36,600 ft³/s corresponds to a river level of 20.6 ft, whereas as streamflow of 56,400 ft³/s corresponds to a river level of 22.85 ft. Stated another way, the flood probability analysis reveals that we are 90-percent sure that the river elevation will be between 20.6 and 22,85 on the Big Piney River at Big Piney for the 1-percent AEP flood.



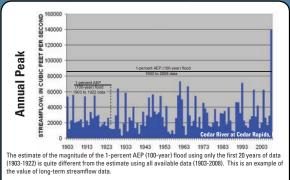
Solid line through data indicated fitted frequency curve; dashed lines indicate 90-percent confidence limits for the Big Piney River near Big Piney, MO.

Speaking of chance...

The 1-percent AEP flood has a 1-percent chance of occurring in any given year; however, during the span of a 30-year mortgage, a home in the 1-percent AEP (100-year) floodplain has a 26-percent chance of being flooded at least once during those 30 years! The value of the 26-percent is based on probability theory that accounts for each of the 30 years having a 1-percent chance of flooding.

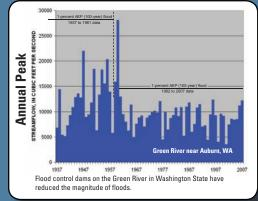
The designation of the "100-year flood" has changed for my river recently–Why?

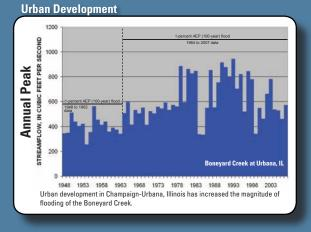
New Information and Additional Data



Collecting more data and updating the 1-percent AEP (100-year) estimate provides better information for agencies charged with managing flood-prone areas and protecting life and property.









Author information

Robert R. Holmes, Jr and Karen Dinicola

For more information on this poster contact: Office of Surface Water 415 National Center Reston, Virginia 20192 703-648-5301

General Information Product 106 April 2010